



UN-GGIM-AP: Regional Committee's Challenges



MEMBER STATES















EXECUTIVE BOARD 2022 - 2025



Mr. Antonius Bambang Wijanarto President

Indonesia



Mr. Hitesh Kumar S Makwana Vice-President



Mr. Shoichi Oki
Vice-President
Japan



Mr. Victor Khoo

Vice-President
Singapore



Ms. Maree Wilson

Australia



Ms. Wenli Feng



Ms. Meizyanne Hicks



Mr. Ali Javidaneh Islamic Republic of Iran



Mr. Alexey Trifonov
Russian Federation (the)



Sr Hazri bin Hassan Malaysia



Mr. Enkhmanlai Anand



Mr. Prakash Joshi Nepal



Mr. Nam Kyungwoong

Republic of Korea (the)





OCTOBER 7TH, 2024 MEXICO CITY





Japan
Director, Planning Division, Geodetic Department
Geospatial Information Authority of Japan

■ gsi-japan-gqim-1@qxb.mlit.go.jp

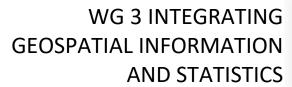
Mr. Basara Miyahara





Mr. Kean Huat Soon
Singapore
Senior Principal Surveyor
Singapore Land Authority

SOON_Kean_Huat@sla.gov.sg





Mr. Ali Javidaneh
Islamic Republic of Iran
Director General
National Cartographic Center

iavidaneh.ali@gmail.com





Mr. Shri Pankaj Mishra
India
Deputy Surveyor General
Survey of India
pankaj mishra.soi@gov.in

WORKING GROUPS AND CHAIRS

Activities (2022 -2024)





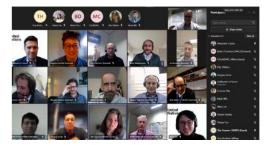


- □ Regional meeting of the Asian and the Pacific at the 14th session of UN-GGIM in New York, 5 August 2024
- ☐ Attendance in the Sessions of UN-GGIM in New York.
- □ Organization of the 12th Plenary Meeting of the UN-GGIM-AP in Bali, Indonesia from 6 to 10 Nov 2023.
- □ President/Vice President of the UN-GGIM-AP attended Plenary meetings of Regional Committees in America, Arab States, and Europe.
- □ Participation in the High-level Seminar on the Integration of Geospatial and Statistical Information held from 28th-30th November 2023 in Bangkok.
- ☐ Continuous maintenance and updating of the UN-GGIM-AP website
- □ Assistance to the United Nations Global Geodetic Centre of Excellence (UN-GGCE) about the upcoming Listening Tour meeting in AP region on 31 Jan 2024.
- ☐ Cloud migration of the UN-GGIM-AP website.
- □ Coordination with the United Nations Global Geospatial Knowledge and Innovation Centre (UNGGKIC) to support regional capabilities development for IGIF and technical support to pilot countries.
- □ Participation in monthly virtual of the UN Geospatial Network (UN-GGIM)
- ☐ Geospatial information related important information and free available online course sharing with all UN-GGIM-AP members (capacity building and developing).
- □ Coordinating Inter-Regional Committee Meeting













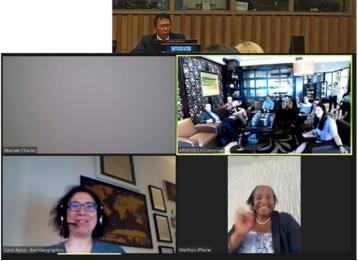


Inter-Regional Committees' Activities:

- □ Coordinating Collaborative Reporting for Agenda #4: Contribution of regional committees to the global geospatial information agenda
- ☐ Connecting Regional Committees' websites
- ☐ Hosting Hybrid Meeting in Bali, Indonesia
- ☐ Hosting a meeting in New York and approving the joint project proposed by UNGEGN







REGIONAL CHALLENGES/ ISSUES

Every year since COVID-19, the number of member states actively contribute to or participate in the UN-GGIM-AP activities decreases to less than 50% (from 56).



Lost contacts

Secretariat is tracing back the contact persons for each country



Finding donor for the activities

For Plenary Meeting India agreed to provide accommodation for some member states. UN-GGKIC will also support some countries.



Identity National Priorities

Conduct regional survey regarding member's national priorities and their expectation

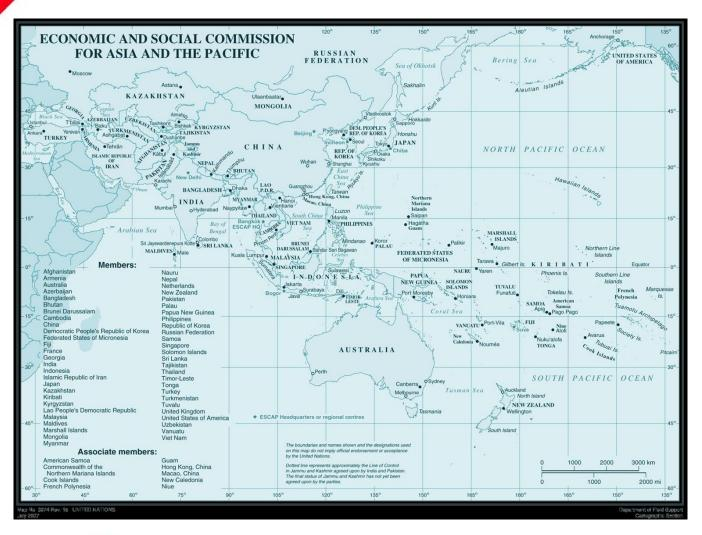


Re-arrange the organisational structure

Learning from America with vocals and Europe with co-chairs











Questions:

- 1. How can vocal be formed like UN-GGIM: Americas can be applied to Asia and Pacific Region? Based on what?
- 2. Co-chairs: one representing Asia and the other representing Pacific/Oceania?

UPCOMING EVENTS

13th UN-GGIM-AP Plenary Meeting and Seminars, New Delhi 26th – 29th November, 2024

REVISED TENTATIVE PROGRAMME SCHEDULE

Workshop with
UNGGKIC on 21-23
October 2024 in Deqing,
China on Enhancing the
management of
geospatial data sharing
for disaster risk
reduction and
sustainable
development

| Date | 09:00 to 10:00 | 10:00 to 11:00 | 11:00 to 13:00 | 13:00 to 14:00 | 14:00 to 15:30 | 15:30 to 16:00 | 16:00 to 17:30 | 17: 30 |
|------------|--|----------------------|--|----------------------|---|----------------------|--|--|
| 26.11.2024 | Registration | Inaugural session | Regional seminar on cadastral & land management (Contd) | | Regional seminar on cadastral & land management | | Regional Seminar on Integration of Geo-spatial & Statistical Information | |
| | 09:30 to 10:30 | 10:30 to 11:00 | 11:00 to 13:00 | Lunch Break | 14:00 to 15:30 | Tea Break | 16:00 to 17:30 | 17: 30 |
| 27.11.2024 | Workshop on "Sustainable operation of GNSS CORS network operation" (Contd) | ak | Workshop on "Sustainable operation of GNSS CORS network operation" | | Regional Seminar on IGIF(Contd) | | Regional Seminar on IGIF | Cultural Programme & Gala Dinner |
| | | Bre | | | | | | |
| 28.11.2024 | PSN Session | Tea Break | Collaboration with other Regional Committees | | WG meetings | | Excursion Visit | |
| | | | | | | | | |
| 29.11.2024 | Pre-plenary discussions and networking | | EB Meeting | | 13 th Plenary Proceedings (Contd) | | 13 th Plenary Proceedings | |





THANK YOU!





OCTOBER 7TH, 2024

MEXICO CITY

